

I. **ADMINISTRATIVE INFORMATION**

Completion Date of Approved Jurisdictional Determination (AJD): 18-AUG-2020 ORM Number: SPA-2020-00217-LCO (Plexxar Capital, LTD. & Hunt Companies)

Associated JDs: N/A Review Area Location1:

State/Territory: Texas City: El Paso County/Parish/Borough: El Paso County

☐ There are area (com ☐ There are	review area (or "waters of the appropr	complete table in section e United States" within Cliate tables in section II.C ter features excluded fror	ean Water Act jurisdiction within the review
		1899 Section 10 (§ 10) ²	
§ 10 Name	§ 10 Size	§ 10 Criteria	Rationale for § 10 Determination
N/A Clean Water	Act Section 4	04	
Clean Water		04 nal Navigable Waters ((a (a)(1) Criteria)(1) waters) ³ Rationale for (a)(1) Determination
Clean Water A	s and Tradition	nal Navigable Waters ((a	
Clean Water A Territorial Sea (a)(1) Name	s and Tradition (a)(1) Size N/A	nal Navigable Waters ((a	Rationale for (a)(1) Determination
Clean Water A Territorial Sea (a)(1) Name N/A Tributaries ((a) (a)(2) Name N/A	s and Tradition (a)(1) Size N/A)(2) waters): (a)(2) Size N/A	nal Navigable Waters ((a) (a)(1) Criteria	Rationale for (a)(1) Determination N/A Rationale for (a)(2) Determination N/A

¹ Map(s)/Figure(s) are attached to the AJD provided to the requestor.

² If the navigable water is not subject to the ebb and flow of the tide or included on the District's list of Rivers and Harbors Act Section 10 navigable waters list, do NOT use this document to make the determination. The District must continue to follow the procedure outlined in 33 CFR part 329.14 to make a Rivers and Harbors Act Section 10 navigability determination.

³ A stand-alone TNW determination is completed independently of a request for an AJD. A stand-alone TNW determination is conducted for a specific segment of river or stream or other type of waterbody, such as a lake, where independent upstream or downstream limits or lake borders are established. A stand-alone TNW determination should be completed following applicable guidance and should NOT be documented on the AJD form. ⁴ Some excluded waters, such as (b)(2) and (b)(4), may not be specifically identified on the AJD form unless a requestor specifically asks a Corps district to do so. Corps Districts may, in case-by-case instances, choose to identify some or all of these waters within the review area.

⁵ Because of the broad nature of the (b)(1) exclusion and in an effort to collect data on specific types of waters that would be covered by the (b)(1) exclusion, four sub-categories of (b)(1) exclusions were administratively created for the purposes of the AJD Form. These four sub-categories are not new exclusions, but are simply administrative distinctions and remain (b)(1) exclusions as defined by the NWPR.



D. Excluded Waters or Features

Excluded waters $((b)(1) - (b)(12))^4$:

Exclusion Name	Exclusion Size	Exclusion ⁵	Rationale for Exclusion Determination
SPA-2020-	50 acres	(b)(3) Ephemeral feature,	The waterways identified within the project
00217		including an ephemeral	area resides within the Chihuahua desert.
		stream, swale, gully, rill, or	This region consists of a dry climate with a
		pool	limited rainy season from midspring to mid-
			autumn. Review of recent aerial imagery
			during that time frame showed no
			observable indicators of flow. Additionally,
			recent site photos confirmed that the
			streams are in fact ephemeral features (see
			attached photos 1-12). The waterway does
			not have any connection to a ground water
			source and upper reaches of the system
			does not receive runoff from snowpack
			throughout the year. The only source of flow
			that the stream system receives is from high
			intensity precipitation events and runoff from
			adjacent urban developed storm water
			facilities. The waterway does not exhibit a
			riparian corridor and only upland vegetative
			species were observed.

III. SUPPORTING INFORMATION

- A. Select/enter all resources that were used to aid in this determination and attach data/maps to this document and/or references/citations in the administrative record, as appropriate.
 - X Information submitted by, or on behalf of, the applicant/consultant: Kimley-Horn and Associates. INC.
 - This information is sufficient for purposes of this AJD.
 - Rationale: N/A or describe rationale for insufficiency (including partial insufficiency).
 - _X_ Data sheets prepared by the Corps: National Wetland Plant List.
 - _X Photographs: Aerial: Sheet 1. Location Map (Plexxar 50-ac, Tract C.); Sheet 2. USGS Topo Map; Sheet 3. Recent Aerial.
 - Site Photographs: Ephemeral streams within the project area; September 1, 2020
 - X Corps Site visit(s) conducted on: September 1, 2020.
 - Previous Jurisdictional Determinations (AJDs or PJDs): ORM Number(s) and date(s).
 - **X** Antecedent Precipitation Tool: See discussion in Section III.B.
 - _X_ USDA NRCS Soil Survey: Albuquerque District Regulatory Viewer
 - X USFWS NWI maps: Albuquerque District Regulatory Viewer

¹ Map(s)/Figure(s) are attached to the AJD provided to the requestor.

² If the navigable water is not subject to the ebb and flow of the tide or included on the District's list of Rivers and Harbors Act Section 10 navigable waters list, do NOT use this document to make the determination. The District must continue to follow the procedure outlined in 33 CFR part 329.14 to make a Rivers and Harbors Act Section 10 navigability determination.

³ A stand-alone TNW determination is completed independently of a request for an AJD. A stand-alone TNW determination is conducted for a specific segment of river or stream or other type of waterbody, such as a lake, where independent upstream or downstream limits or lake borders are established. A stand-alone TNW determination should be completed following applicable guidance and should NOT be documented on the AJD form.

⁴ Some excluded waters, such as (b)(2) and (b)(4), may not be specifically identified on the AJD form unless a requestor specifically asks a Corps district to do so. Corps Districts may, in case-by-case instances, choose to identify some or all of these waters within the review area.

⁵ Because of the broad nature of the (b)(1) exclusion and in an effort to collect data on specific types of waters that would be covered by the (b)(1) exclusion, four sub-categories of (b)(1) exclusions were administratively created for the purposes of the AJD Form. These four sub-categories are not new exclusions, but are simply administrative distinctions and remain (b)(1) exclusions as defined by the NWPR.



X USGS topographic maps: Albuquerque District Regulatory Viewer

Other data sources used to aid in this determination:

Data Source (select)	Name and/or date and other relevant information	
USGS Sources	Water Watch (2020)	
USDA Sources	Land Resource Regions and Major Land Resource Areas of the United States, the Caribbean, and the Pacific Basin (USDA Handbook 296, issued 2006)	
NOAA Sources	U.S. Drought Monitor (2020)	
USACE Sources	National Wetland Plant List (2018)	
State/Local/Tribal Sources	Drought monitoring report for Texas (2020)	
USDA/NRCS; Digital Globe	USDA/ NRCS Plants Database (2020); Digital Globe, G-EGD/EVWHS aerial imagery (8-10-2020)	

- **B.** Typical year assessment(s): The Data provided by USGS and NOAA indicates that the project site resides within an arid region experiencing moderate hydrologic drought and the conditions are expected to continue. Additionally, the Antecedent Precipitation Tool indicates that this general area is drier than normal. As such, the evaluation of the proposed project site for this AJD has not been conducted during a typical year. Therefore, additional data has been obtained and reviewed to support our jurisdictional determination.
- C. Additional comments to support AJD: The review area is located within the city limits of El Paso, Texas and is comprised of the geographic boundary of the proposed scope of work, which encompasses approximately 50 acres. The single waterway identified in the review area is located within the arid Chihuahua desert. More specifically, the review area falls within the Southern Desertic Basins, Plains, and Mountains region (USDA Handbook 296, issued 2006).

This region consists of a dry climate with a limited rainy season from midspring to mid-autumn. The average annual precipitation for this area is between 8 to 14 inches, with little winter precipitation, snowfall is minimal to non-existent. Temperatures in this area range from 35 to 40° Celcius (C) (95 to 104°Farenheit [F]); and the average annual temperature is 24° C (75° F). Soils are well drained, and the water table exceeds 80 inches in depth.

Vegetation in the area of review was identified using aerial imagery and consists predominantly of Creosote (*Larrea tridentate*) and Honey Mesquite (*Prosopis Mutica*) and sparse upland bunch grasses. Based on the data provided by the applicant and obtained by the Corps Regulator, the waterway within the review area is an ephemeral stream.

¹ Map(s)/Figure(s) are attached to the AJD provided to the requestor.

² If the navigable water is not subject to the ebb and flow of the tide or included on the District's list of Rivers and Harbors Act Section 10 navigable waters list, do NOT use this document to make the determination. The District must continue to follow the procedure outlined in 33 CFR part 329.14 to make a Rivers and Harbors Act Section 10 navigability determination.

³ A stand-alone TNW determination is completed independently of a request for an AJD. A stand-alone TNW determination is conducted for a specific segment of river or stream or other type of waterbody, such as a lake, where independent upstream or downstream limits or lake borders are established. A stand-alone TNW determination should be completed following applicable guidance and should NOT be documented on the AJD form.

⁴ Some excluded waters, such as (b)(2) and (b)(4), may not be specifically identified on the AJD form unless a requestor specifically asks a Corps district to do so. Corps Districts may, in case-by-case instances, choose to identify some or all of these waters within the review area.

⁵ Because of the broad nature of the (b)(1) exclusion and in an effort to collect data on specific types of waters that would be covered by the (b)(1) exclusion, four sub-categories of (b)(1) exclusions were administratively created for the purposes of the AJD Form. These four sub-categories are not new exclusions, but are simply administrative distinctions and remain (b)(1) exclusions as defined by the NWPR.





Figure 1: Plexxar 50-Acre Tract C., Digital Globe Imagery on August 10, 2020.

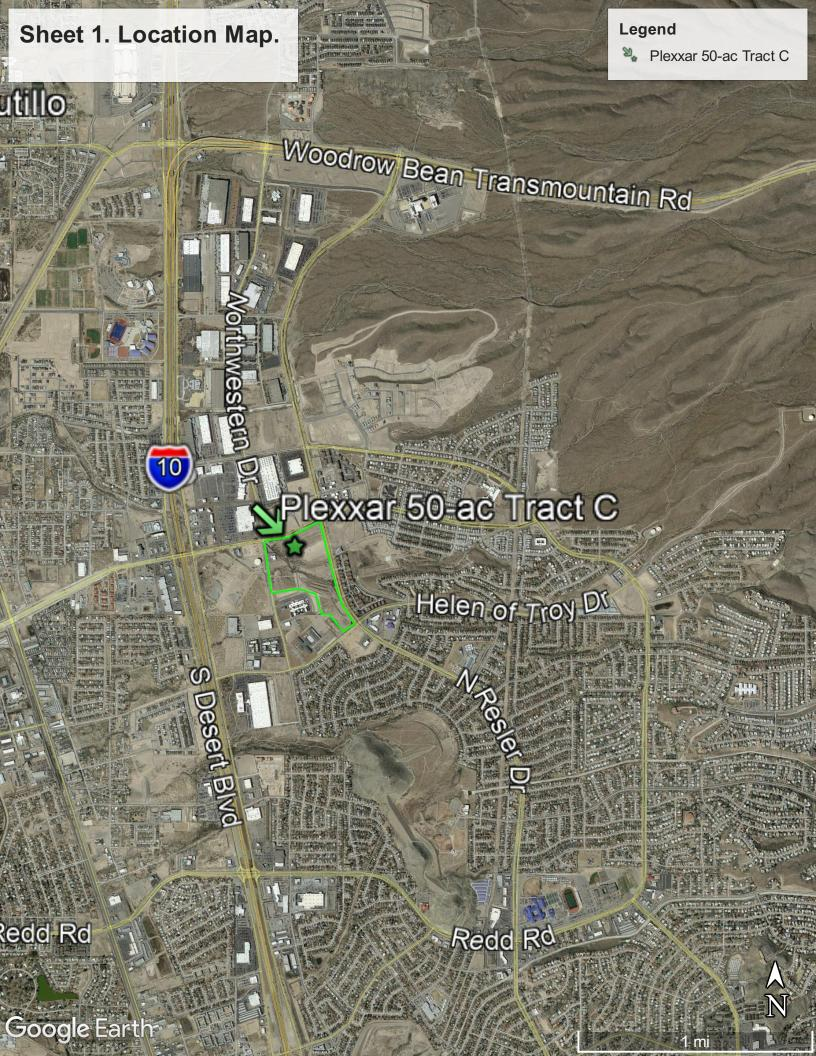
¹ Map(s)/Figure(s) are attached to the AJD provided to the requestor.

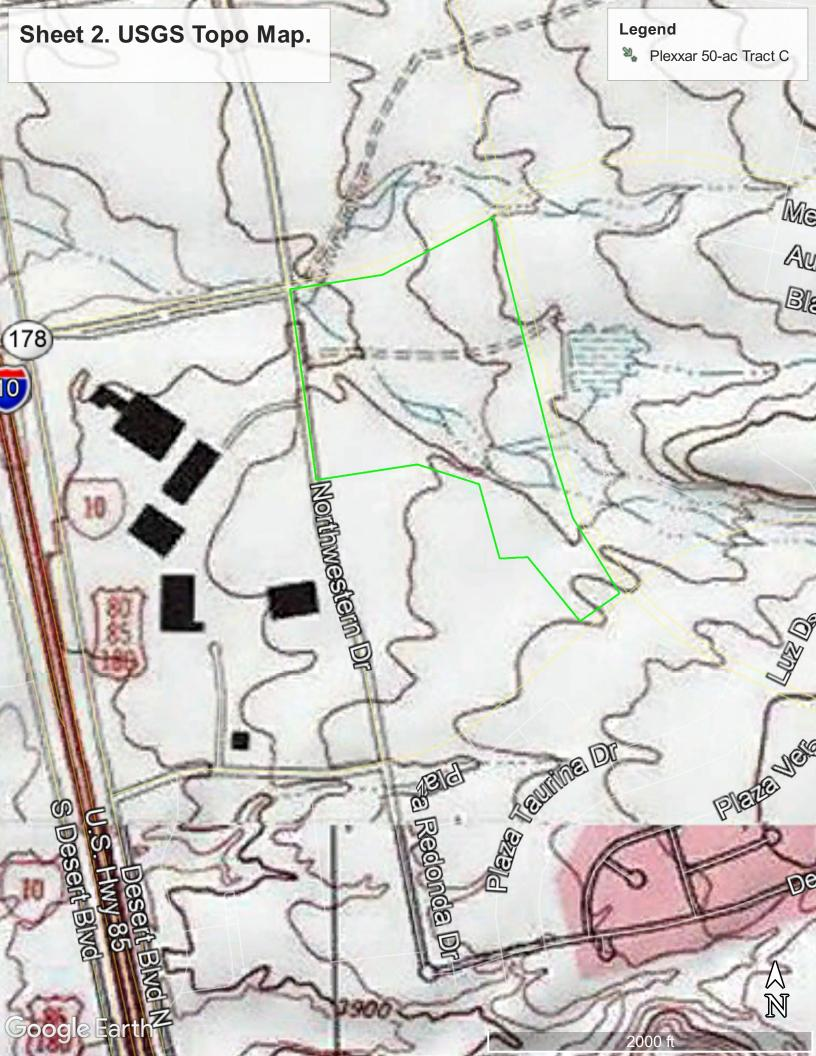
² If the navigable water is not subject to the ebb and flow of the tide or included on the District's list of Rivers and Harbors Act Section 10 navigable waters list, do NOT use this document to make the determination. The District must continue to follow the procedure outlined in 33 CFR part 329.14 to make a Rivers and Harbors Act Section 10 navigability determination.

³ A stand-alone TNW determination is completed independently of a request for an AJD. A stand-alone TNW determination is conducted for a specific segment of river or stream or other type of waterbody, such as a lake, where independent upstream or downstream limits or lake borders are established. A stand-alone TNW determination should be completed following applicable guidance and should NOT be documented on the AJD form.

⁴ Some excluded waters, such as (b)(2) and (b)(4), may not be specifically identified on the AJD form unless a requestor specifically asks a Corps district to do so. Corps Districts may, in case-by-case instances, choose to identify some or all of these waters within the review area.

⁵ Because of the broad nature of the (b)(1) exclusion and in an effort to collect data on specific types of waters that would be covered by the (b)(1) exclusion, four sub-categories of (b)(1) exclusions were administratively created for the purposes of the AJD Form. These four sub-categories are not new exclusions, but are simply administrative distinctions and remain (b)(1) exclusions as defined by the NWPR.







Plexxar Capital, Ltd. and Hunt Companies 50-acre Jurisdictional Determination.

Project site photos.




Figure 1; Northern stream entering project area, facing downstream.




Photo 2: Northern stream after entry into project area, facing downstream.



Photo 3: Northern stream converging with Southern stream, Facing downstream.




Photo 4: Southern stream entry into project area, facing downstream.



Photo 5: Southern stream entry into project area, facing upstream.




Photo 6: Sothern stream immediately after entry into project area, facing downstream.



Photo 7: southern stream, overlooking and facing downstream.




Photo 8: Southern stream bed, facing downstream.



Photo 9: Southern stream bed, facing downstream.



Photo 10: Southern stream, facing downstream.



Photo 11: stream before exiting project area, facing upstream.




Photo 12: stream exiting project area, facing upstream.